

#### 2D/3D SCANNERS FOR: DECORPORISED DECORPORI

**OTHER CREATIVE PURPOSES...** 

LET'S PLAY WITH LIGHT

**METIS TECHNOLOGY** 

Scan Director Light Inspector Color Profiler UNLIMITED RESULTS FROM JUST ONE FILE





## RESULT OF REAL SCANNED DATA NATURAL LOOK

FOR MULTI GLOSS EMBOSSING **REAL GLOSS** FOR 100% REPRODUCTION

CHANGE THE WORKFLOW INTERNALLY

STABLE IN HARD ENVIRONMENTS

DESIGNED TO LAST OVER TIME

# FEATURES UNIQUE IGHT INSPECTOR

e.g. LASER ENGRAVED EMBOSSING ROLLERS **3D DEPTH MAP** GENERATING, CONTROLLING, SLICING

RONG SYSTEMS



digital imaging domain for

remote "sensing" applica-

(NASA/Telespazio)

**ABOUT METIS** 

At METIS we continue a family tradition of industrial designers that started almost one century ago. This translates into high engineered and innovative products with unique characteristics and performances always updated to the latest available technology.

All of our scanners and software are 1975 - Start operating in the designed entirely in-house, utilizing the most exacting standards to meet current customers' needs but also anticipating tions from Landsat satellites future requirements and the evolution of the market

METIS is leader in the Industrial and Cultural Heritage markets thanks to various successful patents and many unique capabilities as, for example, the "METIS Photometric Stereo 3D" which revolutionized the way of acquiring 3D data for embossing applications. METIS is today an undisputed point of reference for a sight into the future of digitization. The passion for and dedication to what we do is the road-map that guides every step of our experienced team.

METIS scanners can be found almost everywhere in the world, with customers ranging from the most important decor industries to designers and other creative people. METIS Headquarter is in Rome, Italy. Our main manufacturing center is located in Tuscany.



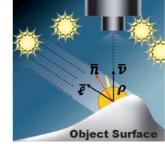
SynchroLight PLUS & PBR

using the Photometric Stereo technique. In 2018, we developed an ultra-light-sensitive 16K camera along with an improved version of the Synchrolight, featuring new LEDs and a light grid. In 2021, we introduced the Synchrolight PLUS, equipped with 8 directional light sources, further boosting scanning speed, enabling fully automatic SuperScans and expanding the scanner capability to PBR map generation. Directly from the METIS software, our customers can today preview in real time the scanned materials in a photo-realistic 3D rendered environment and, if required, adjust the PBR MAPs before exporting them. With our "Batch Process PBR tool" customers can automatically generate Base Color, Roughness, Normal, Displacement, Alpha, Opacity and Metalness MAPs for a fully optimized Metallic-Roughness workflow. With the presets that can be optimized to your render software, MAP creation becomes a breeze

CREATE HI-RES PBR MAPS

nology specifically aimed to 3D scanning

**PBR MAPS** 



the "METIS Photometric Stereo 3D" we were able to precisely calculate the height/elevation of fine details over the surface of the scanned material. Subsequently, METIS scanners and software acquired the capability of generating high resolution 3D data to record the height of the surfaces as an alternative to laser or confocal systems. To this end,

we also discarded previous "Stereoscopic" methods that were evidently lacking accuracy and prone to errors.

The Photometric Stereo technique, known since 1980s, has never been applied to a scanner due to its complexity. Starting from its basic principles, between 2010 and 2014 we developed new and exclusive mathematical algorithms. Thus the "METIS Photometric Stereo 3D" was born.

Since 2014. METIS scanners quickly provide infinite combinations of light. surface information for generating a Depth and a Glossy Map that can be 3D data, gloss, etc., in a completely automated way and without the need used for 3D printing/engraving/visualization. for an expert user. Moreover, Color and 3D information are available almost at the same time and match at pixel level. Nowadays, the Photomet-Optional, the Light Inspector Software is also available as standalone verric Stereo technique is the most desirable and successful way to generate sion. This brings the creative part back to the creatives and can optimize 3D and embossing data making METIS scanners the preferred choice for decor industries and creatives your workflow.

**METIS Photometric Stereo 3D** 

In 2014, thanks to the introduction of

METIS 3D Calculation

## INTERNALLY OR EXTERNALLY AS PART OF AN INDUSTRIAL CHAIN MPROVED WORKFLOW OPTIMIZED FOR VARIOUS APPLICATIONS LIKE ENGRA

## **USER FRIENDLY INTERFACE** EASY TO LEARN COMPATIBLE WITH ALL METIS SCANNERS

## ALWAYS THE BEST COLOR ACCURACY INPUT / OUTPUT / CUSTOM COLORS / DISPLAY

## THOUSANDS OF VISUAL APPEARANCES **REALTIME EDIT** ELECTION OF DIFFERENT LIGHT COMBINATION

## SEE ALWAYS YOUR CHANGES AND SWITCH BETWEEN PRESETS IME 2D/3D PREVIEW ALSO IMPORT A RETOUCHED DEPTH MAP FILE e.g. FROM PHOTOSHOP



Part of the user interface


### METIS SuperScan Mode

The SuperScan is a sophisticated but completely automated acquisition mode, uniquely available in METIS scanners which consist in scanning the original several times (from 2 to 8 passes are required depending on the original type and application). During the SuperScan passes, light direction and intensity is finely modulated and all possible light schematics are saved into a single pro-

prietary file with extension .MDC.

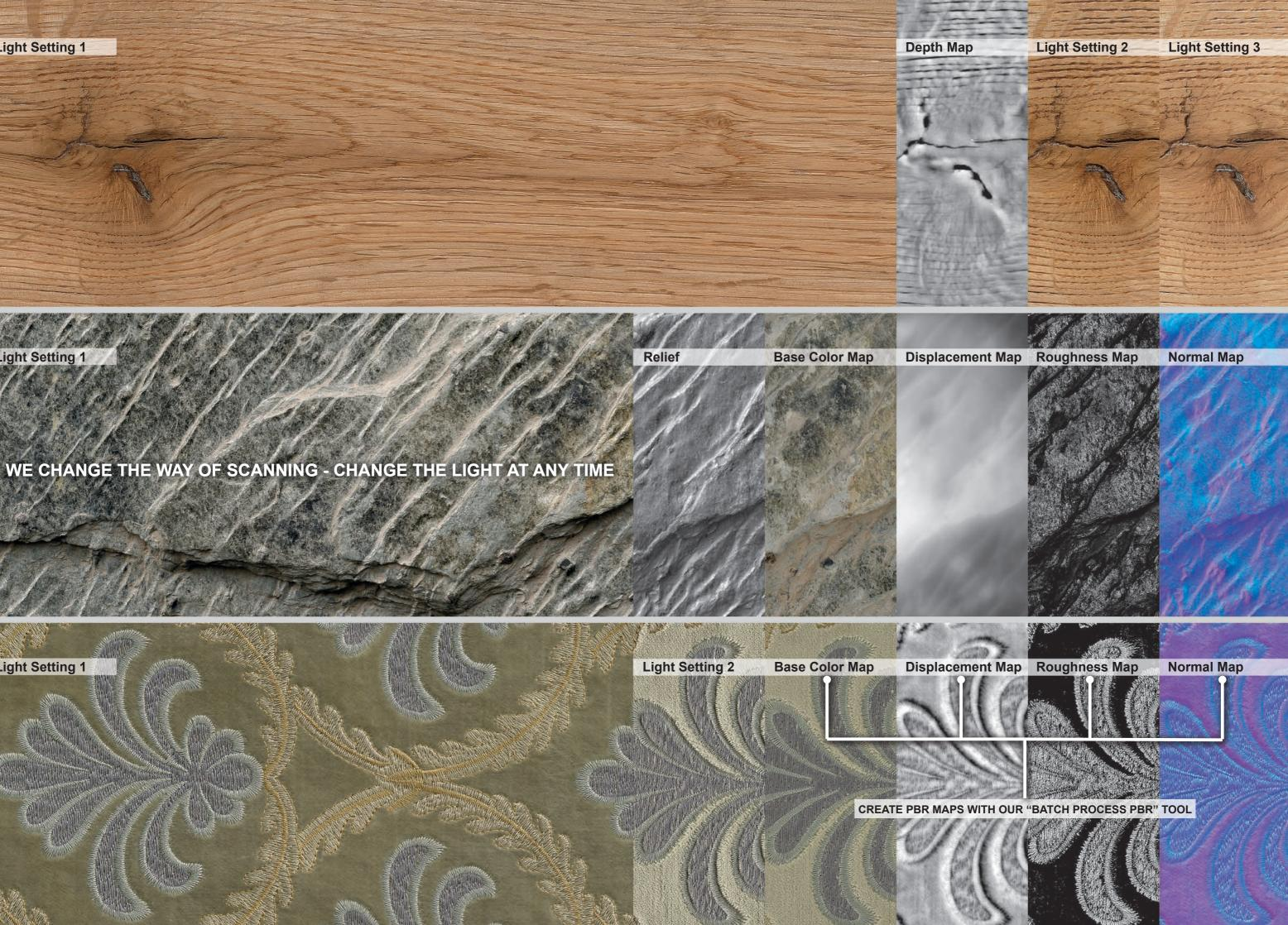
### The additional information provided in the MDC file allow:

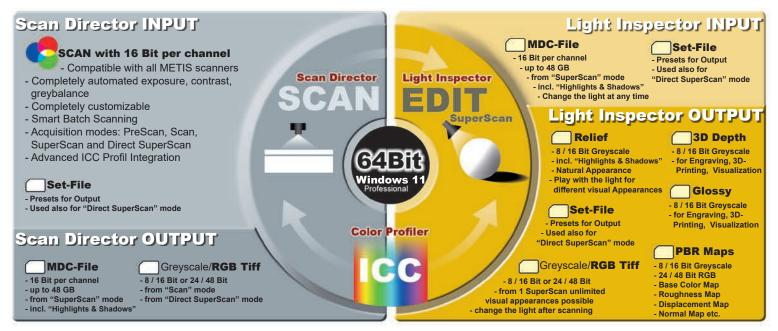
reprocessing the light schematic at any moment with our Light Inspector Software; calculation of a reflectivity map - obtained from scans with different lighting - which allows dealing with reflections and shadows in the images; Use of this purely photographically obtained "Highlights & Shadows" information for combining them with the color information, to achieve absolutely natural and even more three-dimensional look: extrapolating 3D



Light Setting 1

Light Setting 1





### **METIS Scan Director Software**

Specifications:

- Full 64 Bit architecture (OS Windows 10 or 11 Prof. 64 Bit)
- Workstation based on CPU Intel i9, SSD unit, RAM 64GB
- Compatible with all METIS DRS-DCS and METIS PM3D scanners
- Image processing is always 16 Bit per channel; can scan very large files (up to 48 GB in METIS MDC SuperScan format)
- Acquisitions modes: PreScan, Scan, SuperScan, Direct SuperScan
- New "high dynamic" and "low noise" modes
- Customizable prescan limits
- OverSampling scanning option
- Completely automated exposure, contrast, greybalance handling
- Advanced ICC profile integration (full ICC support); METIS Color Profiler software is also available as standalone version
- Includes specific tools aimed to set METIS scanners according to FADGI, ISO 19264-1 and METAMORFOZE guidelines

Features:

- Can output color (24/48 Bit) or greyscale (8/16 Bit)
- Powerful automatic or custom greybalance
- New autoexposure / autolevel tool with customizable black/white point target values

#### **METIS Light Inspector Software**

(Software integrated but also available as standalone version) General Features:

- All information related to a specific scanned original are contained into a unique file (the MDC file), avoiding the risk related to having a spread set of data
- Can run as a standalone. Optional additional licenses of the Light Inspector software allow processing MDC files on a different workstation (e.g. in the Design Department) leaving the scanner always free to acquire new originals
- Can preview, edit and optimize very large MDC files (even >20GB) in almost real time
- Can process even the largest MDC files in a matter of a few minutes
- Full ICC profile support for accurate color management (preserve correctness of scanned data and visualization over a calibrated display)
- Workflow optimized for various applications: Traditional Engraving (milling, etching, laser) // Ceramic // Flooring // Wallpaper // Textile // Fine Art Reproduction
- · PBR Materials automated map creation with 1-Click

### **METIS Systems s.r.l.** Via del Fontanile Arenato 295 00163 Rome Italy

Tel. +39.06.6615.0066 Fax +39.06.6614.1265 E-mail: info@metis-group.com WEB: www.metis-group.com



**Specific Features:** 

- Can provide thousands of different Visual Appearances through the selection of different light combinations. Providing always natural appearance as the different lights are the result of real scanned data and not artificially created. Some examples are:
- Flat appearances (with low or high reflections)
- 3D appearances from various directions and with customizable intensity
- Can minimize or maximize reflections
- Can extrapolate a Glossiness Map for various uses:
  - Used as a spot channel in printing applications (for adding special inks or finishing varnishes)
  - Used as a gloss layer for top laser engraving applications
  - Used in PBR applications (Physically Based Rendering)
- Can Extrapolate a Normal Map for PBR applications (Physically Based Rendering)
- Can Extrapolate a 3D Depth Map for various uses:
- · Traditional Engraving / Etching (Milling, chemical, laser)
- Digital Embossing (Multi-Pass and Single-Pass)
- Used as a Bump Map or Displacement Map in PBR applications (Physically Based Rendering)
- Can optimize 3D Depth Map for the different uses with many different options:
  - Very powerful flattening filter for optimizing and minimizing the embossing thickness for specific requirements
  - Manual and automatic optimization of 3D limits
- Roughness control
- Various output selectable: 16/8/1bit including slices
- Real Time 3D Preview of 3D settings for visual evaluation including glossiness simulation
- Can save all settings and preferences into a reusable profile that can be applied to different MDC files

#### Additional Features:

- Batch processing of different MDC files using a custom created profile
- Very powerful Stitching tool allows to scan a large/long original (exceeding the scanner size) in multiple parts and automatically stitching all color/glossiness/3D information at once and maintaining perfect register between the different layers
- Possibility to reimport a Depth Map file (TIFF file) for further evaluation and optimization. This is useful when Depth Map needs first to be retouched in third parties software
- Optimized output for post-processing in specialized software (e.g. AVA CADCAM)

